













WHERE QUALITY COUNTS

Nationwide • Dependable • Construction

ND Civils & Groundworks Ltd are a family owned, highly experienced Civil Engineering company with over 30 year's experience in the Civil Engineering & Groundworks sector. We specialise in industrial units, housing developments and commercial retail parks.

We pride ourselves in working closely with our clients. Whether contracts are local or nationwide, we ensure a close relationship is maintained throughout our projects.

A majority of our work is based in the North West of England but we have the capability to work nationwide.





www.NDcivils.com Ol253 702 800

Page 1

NOTES FOR COMPETITORS

The contents of this Road Book provide all the information necessary to complete the required Road Sections and Stages in accordance with R33. The Tulip Section describes the correct route to be taken and must be followed in order as published.

Red Flag Procedure As per Blue Book R24.4.5. / R25.6.4

On any special stage where extreme circumstances make it necessary to neutralise the competition, for example, where spectator safety is compromised, or to authorise the movement of non-competing or rescue vehicles, the organisers will implement the Red Flags procedure.

Upon seeing a Red Flag you MUST immediately and significantly reduce speed as well as being prepared to stop at any time.

At no time must you overtake any safety vehicle you encounter on the special stage route.

You must then follow the instructions of any marshals and/or stage safety personnel and maintain this reduced speed until leaving the special stage. Failure to comply with this rule will incur a penalty at the discretion of the Clerk of the Course.

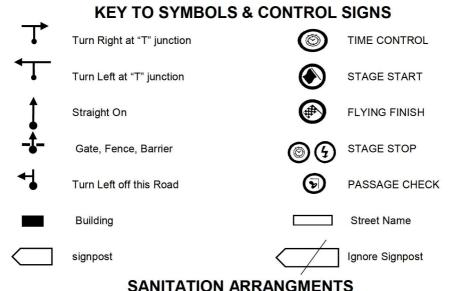
The Road Section. Not all junctions have been included. Where no junction appears in the Road Book, you should continue along the road on which you are travelling. Road signs, Street names and other information are those in place at the time of the initial route survey and may be subject to change. The overall speed between Special Stages has been set to a low average in order to transit safely the built-up areas en-route. Remember that any time taken for roadside servicing (By The Crew) will eat into the Target Time allowed and consequently increase the average speed required. We have appointed Judges of Fact to observe Driving Standards and will apply penalties to any crew who are adversely reported. Please observe all Quiet Zones and Speed limits - we know the Police will!

Special Stage Procedure. On arrival at the Arrival Control you will be given a Start Time for that stage. Note 30.2.3. Competitors must not leave the Special Stage Arrival Control unless ready to start a Special Stage.

Results Queries. A Results Query Form can be found at the back of this book. Please fill out the form and hand in to the Competitor Liaison Officer at Rally H.Q.

2

Retirements. Please telephone Rally H.Q.with details of your retirement. Telephone No. 01995 262656 We will post any required messages on to the Official Notice Boards. You should also hand in your Time Cards, together with a completed Damage Declaration form (at the back of this book) to the nearest Time Control Marshal, or to a travelling Official, or to Rally H.Q.



OANTATION ARRANGMENTO

In accordance with Blue Book Regulation R2.1.11, the event has arranged for appropriate sanitation to be available throughout the route.

Fixed permanent toilets are available at:

- •Rally HQ and Service Area at Myerscough College within the college buildings
- Spectator parking locations at Scorton Steam Fair Ground
- Chipping Showground
- Bowland Wild Boar Park
- Beacon Fell Visitor Centre

In addition, temporary toilets will hired and sited at or near to

- All stage arrival controls
- •All finish controls
- Spectator areas
- VIP areas
- •Some mid point stage locations as agreed with Stage Commanders Hand washing and sanitising facilities will be available at all of the above locations

CONTROLS / TIMING AND PENALTIES

MC 1&2	C 1&2 Main Time Control Stars & Finish Of Legs					
Penalty for early booking in	1 minute for each minute before due time.					
Penalty for late booking out	10 seconds per Min					
Due Times for MC2 will be issued at TC5B						
Time Penalty Carries Toward Maximum Lateness Of 15 Minutes						

TC1 / TC2 Etc.	Stage Arrival Time Control 1, 2 etc.
Penalty for early arrival	1 minute for each minute under Road Section Target Time
	Penalty free, but note 1 minute per minute carries toward 15
in	mins maximum lateness

SS 1 / SS 2 Etc.	Special Stage Start Time Control 1, 2 etc.				
Penalty for early arrival	No penalty. 3 minutes allowed from Stage Arrival				
Not being ready to start a Stage when instructed	10 minutes				
Penalty for Jumped Start	1 minute added to Stage time				

SF1 / SF 2 Etc.	Special Stage Finish Time Control 1, 2 etc.			
Penalty for arrival under Bogey	Stage Bogey Time			
Penalty for arrival over Bogey, but under Stage Target	Actual Time Taken			
Penalty for arrival over Target	Target Time			
NOTE - time taken over Target Time is carried toward maximum lateness				

Page 4

CONTROLS / TIMING AND PENALTIES CONT'D

TC5A/B	Time Control at Service IN & Out
Penalty for early arrival	1 minute for each minute under Road Section Target Time
Penalty for late booking in	Penalty free, but note 1 minute per minute carries toward 15 mins maximum lateness

PC	Passage Check Card collection				
Penalty for early arrival					
Penalty for late booking out	No penalty				

TC10A/B & MC 3	Main Time Control 3				
Penalty for early arrival	No penalty				
Penalty for late booking in	Penalty free, but note 1 minute per minute carries toward 15 mins maximum lateness				
**NOTE -No penalty for entering these controls early at the end of the event However, you must ensure correct road target time is entered on card.					

GENERAL NOTES

Accumulated lateness is reduced to zero at the start of each Leg.

Penalty for not completing a Stage correctly Stage Target

Penalty for non-compliance with Road Book 10 minutes

First Competitor on Scene

If the competitor is still in the vehicle and the vehicle is on fire GET THEM OUT IMMEDIATELY.

If the competitor is still in the vehicle, is responsive and there is no risk of fire:

Approach from the front, look them in the eyes

Do they seem aware of their surroundings?

Speak to them, ask their name - do they respond?

Any pain, loss of feeling - if yes keep them where they are!

Keep them calm and keep them talking.

DO NOT MOVE THEM UNTIL PROFESSIONAL HELP ARRIVES.

Do nothing else

If the competitor is still in the vehicle, is unresponsive and there is no risk of fire:

Stop any life-threatening bleeding by applying direct pressure/ plugging the wound

Ensure an open airway

Immobilise the head and c-spine (neck)

Check if they are breathing

Treat any non-life threatening bleeding

DO NOT REMOVE THEIR HELMET

UNLESS THERE IS NO OTHER WAY TO ENSURE AN OPEN AIRWAY.

If the competitor is out of the vehicle:

Do not grab hold of them - they might be unaware of what is happening and become combative.

Guide them to a place of safety away from the incident and other competitors.

Speak to them, ask if they are OK?

Keep someone with them.

Once in a safe place, assess them for injuries:

Are they aware of their surroundings?

Any signs of injury / are they experiencing pain?

DO NOT LET THEM WANDER AROUND, BUT KEEP THEM UNDER OBSERVATION

Afterwards please write a short report for the organisers and either hand it to the first control official that you reach or to the Competitor Relations Officer. This report should cover the facts as you know them and include times of the incident starting and when you left the scene; always include your own details so that the organisers can, if necessary, contact you.

For all incidents, please ensure that appropriate safety warning signs, such as the Warning Triangle and SOS/OK Board, are prominently displayed to all following competing cars.

6

Legend Fires North West Stages 2024 Saturday Schedule Leg 1 & 2

MOTORSPORT



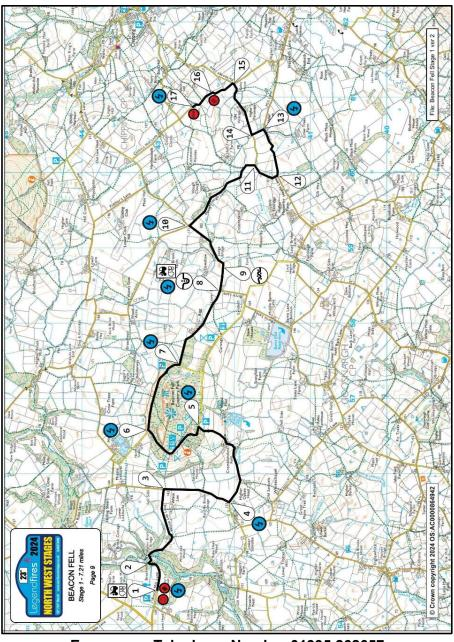
Control	Location	SS Dist Miles	Bogey Time	Liaison Dist. Miles	Target Time	Car 1 Due Time	Ave Speed (Mph)
Distance To N		28.77		40.52			
MC1	Myerscough			500 5000	5010 0000	08:41	
TC1				5.15	00:16	08:57	20
SS1	Beacon Fell 1					09:00	
SF1		7.21	05:25		00:11	09:11	
TC2				1.39	00:06	09:17	14
SS2	Long Knots 1					09:20	
SF2		4.37	03:17		00:07	09:27	
TC3				14.11	00:35	10:02	25
SS3	Crossgill 1	c 24	04.44			10:05	
SF3		6.31	04:44	42.04	00:09	10:14	2.5
TC4				12.81	00:31	10:45	25
SS4	Hawthornthwaite 1	4.60	02.20			10:48	
SF4		4.62	03:28	4.22	00:07	10:55	4.0
TC5				1.22	00:06	11:01	13
SS5 SF5	Nicky Nook 1	c 2c	04.43			11:04	
TC5A	Coming (In)	6.26	04:42	5.84	00:09	11:13	22
TC5A	Service (In) Service (Out) / ReGroup In			5.84	00:16 00:50	11:29 12:19	22
MC2	Regroup Out				00:50	13:09	
Saturday Le					00.50	13.03	
Distance To F	~	28.77		41.88			
TC6				5.15	00:16	13:25	20
SS6				0.20	00.20	13:28	
SF6	Beacon Fell 2	7.21	05:25		00:11	13:39	
TC7				1.39	00:06	13:45	14
SS7						13:48	
SF7	Long Knots 2	4.37	03:17			13:55	
TC8				14.11	00:35	14:30	25
SS8						14:33	
SF8	Crossgill 2	6.31	04:44			14:42	
TC9				12.81	00:31	15:13	25
SS9						15:16	
SF9	Hawthornthwaite 2	4.62	03:28			15:23	
TC10				1.22	00:06	15:29	13
SS10	Niele Nook 3					15:32	
SF10	Nicky Nook 2	6.26	04:42			15:41	
TC10A	Holding Control In (Booths) Early Arrival Permitted			7.20	00:17	15:58	26
TC10B	Holding Control Out (Booths)				00:10	16:08	
MC3	Cherestanc Sq Finish Ramp				00:02	16:10	
Overall Total		57.54		82.40			

V11 7/1/24

Saturday 23rd March								
From: MC1	Myerscou	gh	To: TC1 B	eacon Fell 1		Page		
Distance	5.15	Time Mins 16:00		Ave Speed Mph	20	7		
	ance		ction	Inform	ation	Miles to		
Total	Inter					TC		
0.00	0.00			MC1 Motorsports Centre		5.15		
0.11	0.11			2		Join St Mich	ael's Road	5.04
0.19	0.08	3		3		Ignore 'Service (To The		4.96
0.99	0.80	4		Lancasi 30 Es	ter A6	4.16		
1.84	0.85	5		5		Barton Gran Centre (To		3.31
2.33	0.49			Oakencl Calder \ Inglewh	/ale 4	2.82		

From: MC1 Myerscough To: TC1 Beacon Fell 1								
Distance	5.15	Time Mins 16:00		Ave Speed Mph	20	Page 8		
Dista Total	ance Inter	Dire	ction	Inform	ation	Miles to TC		
2.70	0.37	7				Chipp Longri	ing dge	2.45
3.16	0.46	8		May L	ane	1.99		
4.10	0.94	9	Ø	Cla School	aughton 1 & Church	1.05		
5.10	1.00	10		Brock Mill	Lane	0.05		
5.15	0.05	11		TC1 Stage	Arrival 1	0.00		

SS1 White Feather Homes Beacon Fell 1



Emergency Telephone Number 01995 262657

SS1	White F	eather H	lomes E	Beacon F	ell 1	Page
Distance	7.21	Bogey 05:25 Target 11:00			11:00	10
Dista Total	ance Inter	Direc	tion	Inform	nation	Miles to
0.00	0.00	1		Stage	Start 即 ④	7.21
0.26	0.26	2		Care Right	Hand Bend	6.95
1.00	0.74	3		Bleasdale Road		6.21
1.56	0.56	4		Crombleho	olme Fold	5.65
2.41	0.85	5		Bales on Insi Prevent		4.80
3.02	0.61	6	→ <u> </u>	Long Chip	ridge ping	4.19

Saturday 23rd March							
SS1 White Feather Homes Beacon Fell 1							
Distance	7.21	Bogey	05:25	Target	11:00	11	
Dist	ance					Miles to	
Total	Inter	Direc	ction	Inforn	nation	TC	
3.69	0.67	7		Rig L	ane	3.52	
4.40	0.71	8)— •	Bus Stop	_	2.81	
4.58	0.18	9		Chicane Care. In 0.09 Hidden Bridge Parapet On Right		2.63	
5.04	0.46	10		Bale O	n Apex	2.17	
5.80	0.76	11	/			1.41	
6.03	0.23	12	_			1.18	

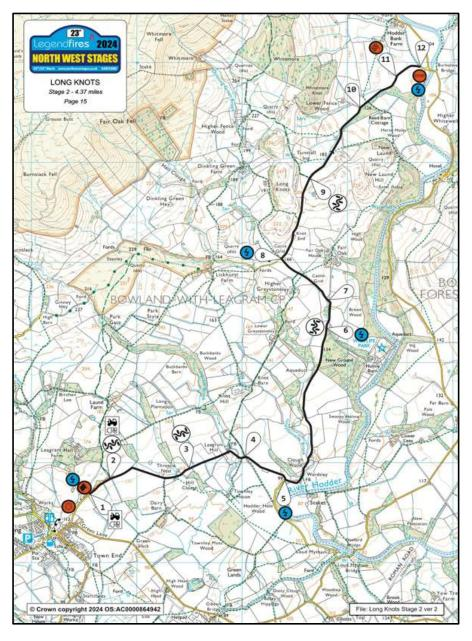
Saturday 23rd March								
SS1	White F	eather F	lomes E	Beacon F	ell 1	Page		
Distance	7.21	Bogey	05:25	Target	11:00	12		
Dista Total	ance	Direction		Information		Miles to		
6.43	0.40	13		3		0.78		
6.53	0.10	14	<u>></u> →	Bales Chipp	Inside	0.68		
7.01	0.48	15		The Preceedi Bend Will I Protecting	lave Bales	0.20		
7.21	0.20	16	-	Flying	Finish	0.00		
7.40	0.19	17	1	Sto	op)			

Saturday 23rd March								
From: Stag	je Finish 1		To: TC2 Lo	ong Knots 1		Page		
Distance	1.39	Time Mins			Ave Speed 14 Mph			
Dista Total	Distance Total Inter		Direction		Information			
0.00	0.00	1		SS1 Stop		1.39		
0.15	0.15	2	•			1.24		
0.85	0.69	3	0	Chippi Inglewi	ng nite	0.55		
1.06	0.20	수 4	Υ	30		0.35		
1.14	0.10	5		Chipping Vi	llage Hall	0.25		
1.21	0.07	<u></u>	<u> </u>			0.18		

From: Stage Finish 1			To: TC2 L	Page		
Distance	1.39	Time Mins	06:00	Ave Speed Mph	14	14

Dist Total	ance Inter	Direction	Information	Miles to TC
1.34	0.13	7	War Memorial	0.05
1.39	0.05	8	TC2 Stage Arrival 2	0.00

SS2 WHITE'S BAKERY Long Knots 1



Emergency Telephone Number 01995 262657

SS	: 1	Page				
Distance	4.37	Bogey 03:17 Target 07:00				16
Dist	ance	Div		Information		Miles to
Total	Inter	Dire	Direction		ation	TC
0.00	0.00	1	1		Stage Start	
0.17	0.17	2		Chica		4.20
0.70	0.53	3	?	Chicane (C	On Jump)	3.67
1.04	0.34					3.33
1.32	0.28	5		Dunsop	Bridge 5	3.05
2.41	1.09	6	<i>*</i>	Wild Box Chica		1.96

Saturday 23rd March								
SS2 WHITE'S BAKERY Long Knots 1								
Distance	4.37	Bogey	03:17	Target	07:00	17		
	ance	Direction		Information		Miles to		
Total	Inter	Direc		11110111	lation	TC		
2.59	0.18	7		Care Bad Dips Junct	s & Bumps To ion 8	1.78		
2.99	0.40	8		③		1.38		
3.52	0.53	9		Chicane		0.85		
4.08	0.56	10				0.29		
4.37	0.29	11		Flying Finish		0.00		
4.53	0.16	·	J ^c	Ste	ор			

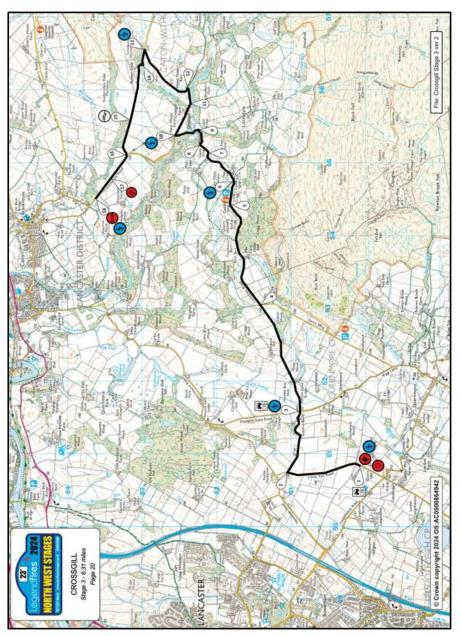
Emergency Telephone Number 01995 262657

12

From: Stag	ge Finish 2		To: TC3 C	rossgill 1		Page
Distance	14.11	Time Mins	35:00	Ave Speed Mph	25	18
Dista Total	ance Inter	Dire	Direction		Information	
0.00	0.00	1		SS2 Stop		14.11
1.40	1.40	2		Dunsop Bridge		12.71
1.47	0.07			Lancaster 15		12.64
1.56	0.09	4			e Village Hall	12.55
7.37	5.81	5		Scotton 7		6.74
8.69	1.32	6	۵	Quernm Lancasi	ore 5 1/4 er 7 1/4	5.42

Saturday 23rd March							
From: Stag	je Finish 2		To: TC3 C	rossgill 1		Page	
Distance	14.11	Time Mins	35:00	Ave Speed Mph	25	19	
Dista	Distance		Direction		ation	Miles to	
Total	Inter	Dire	Ction	IIIIOIIII	auon	TC	
10.52	1.83			Quernmore Lancaster		3.59	
12.91	2.39	8		Quernmore		1.20	
13.00	0.09	9				1.11	
13.98	0.98	10			pproaching ng Right	0.13	
14.11	0.13	11		TC3 Stage Arrival 3		0.00	

SS3 JD Mounsey Crossgill 1



Emergency Telephone Number 01995 262657

		Page				
Distance	6.31	Bogey	Bogey 04:44 Target 09:00			
Dista Total	ance Inter	Direc	Direction		Information	
0.00	0.00	1		Stage Start Wintersmoon Farm Farm		6.31
0.62	0.62	2		Littledale		5.69
1.20	0.58	3		→ ♥ ⑤		5.11
2.19	0.99	4	4		s Farm	4.12
3.16	0.97	5	=	Cattle	e Grid	3.15
3.37	0.21	6		Cattle	e Grid	2.94

Saturday 23rd March								
SS3 JD Mounsey Crossgill 1								
Distance	6.31	Bogey	Bogey 04:44 Target 09:00					
	ance	- Direction Information		Direction		Information		Miles to
Total	Inter			Information		TC		
3.71	0.34	7	1	Cattle	Grid	2.60		
3.81	0.10	8	<i>→</i>	Care Right Hai Outs		2.50		
3.94	0.13	9	 [2.37		
4.14	0.20	10	→	(3)		2.17		
4.44	0.30	11		Littleda	le Hall	1.87		
4.58	0.14					1.73		

Saturday 23rd March								
	SS3 JD Mounsey Crossgill 1							
Distance	6.31	Bogey	Bogey 04:44 Target 09:00					
Dista	ance	Direction		Information				Miles to
Total	Inter	Direc	ction	Intorn	nation	TC		
5.12	0.54	13	13		⑤			
5.26	0.14	14	J	Care Right Ha Outs		1.05		
5.76	0.50	15		Chicane		0.55		
6.09	0.33	16		0.22				
6.31	0.22	Flying Finish		0.00				
6.54	0.23	18		Ste	ор			

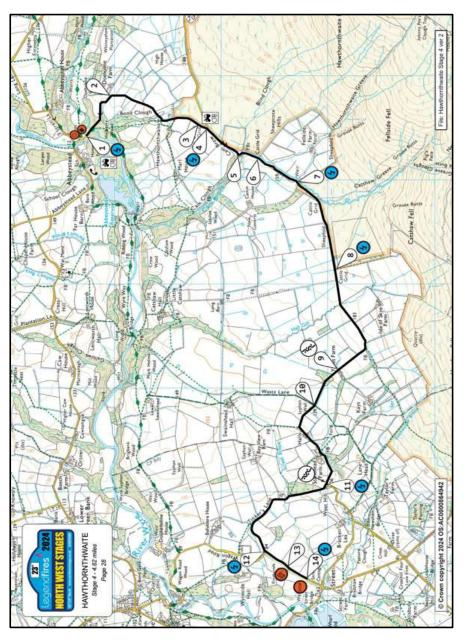
From: Stag	ge Finish 3		To: TC4 H	awthornthwa	aite 1	Page
Distance	12.81	Time Mins			25	24
Dist	ance					Miles to
Total	Inter	Dire	ction	Inform	ation	TC
0.00	0.00			SS3 Stop		12.81
0.28	0.28	2		30		12.53
0.48	0.20	γ 3		20		12.33
0.64	0.16	4		our control of the co		12.17
1.16	0.52	5		Copy Lane		11.65
1.39	0.23	6			nmore 4 eroe 26	11.42

Outerday Zora Maron							
From: Stag	ge Finish 3		To: TC4 Ha	awthornthw	aite 1	Page	
Distance	12.81	Time Mins 31:00		Ave Speed Mph	25	25	
Dist	ance	Divo	ction	lu fo un	4:	Miles to	
Total	Inter	Dire	ction	Inform	iation	TC	
3.42	2.03	7				9.39	
4.18	0.76	8				8.63	
4.35	0.17	9		Newland	s Road	8.46	
4.96	0.61	10		GAVE		7.85	
5.73	0.77	<u>-</u>	—	Competi Approaching Riç _{Galga}	And Turning	7.08	
6.77	1.04	12		Abbey	stead 6	6.04	

Catalady Lord Maron							
From: Stag	ge Finish 3		To: TC4 H	awthornthw	Page		
Distance	12.81	Time Mins	31:00	Ave Speed Mph			
Dist	ance	Direction		1	4.	Miles to	
Total	Inter	Dire	ction	Inform	ation	TC	
7.59	0.82	13				5.22	
8.02	0.43	14		To Next	rrow Road Junction Moss Road	4.79	
9.16	1.14	15		Bowla Bar		3.65	
10.28	1.12	16		GOE		2.53	
12.16	1.88	17		Abbeyste	ead 1/2	0.65	
12.65	0.49	18		Abbeyste Hall. Turn Car Park If	Right Into	0.16	

			-			
From: Stag	je Finish 3	To: TC4 Ha		awthornthw	Page	
Distance	12.81	Time Mins 31:00		Ave Speed Mph	25	27
Dista	Distance		Direction		Information	
Total	Inter	Dire	Ction	IIIIOIII	iation	TC
12.75	0.10	19	Ė.	Through Si	one Pillars	0.06
12.81	0.06	20		TC4 Stage	e Arrival 4	0.00

SS4 2300 Club / Delta Drives and Controls Hawthornthwaite 1



Emergency Telephone Number 01995 262657

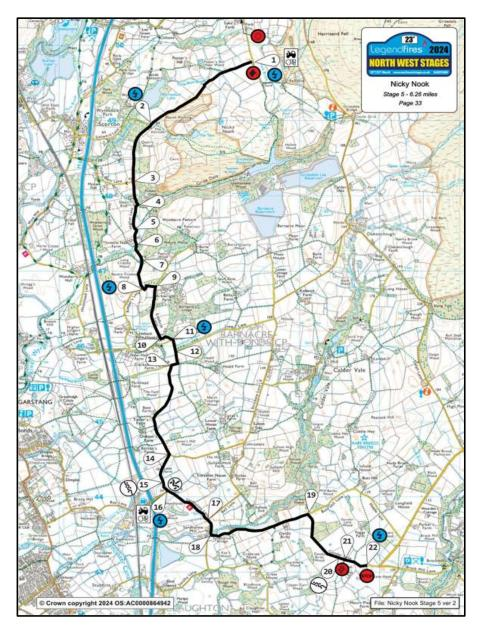
SS4 2300 Club / Delta Drives and Controls Hawthornthwaite 1						
Distance	4.62	Bogey 03:28		Target	07:00	29
Dista	ance	Division	-1	Information		Miles to
Total	Inter	Direc	ction	Intorn	nation	TC
0.00	0.00	1		Stage		4.62
0.29	0.29	2				4.33
0.86	0.57	3		Cattle	e Grid	3.76
0.93	0.07	4		> ≅	9	3.69
1.16	0.23	5				3.46
1.26	0.10	6		Cattle	e Grid	3.36

Saturday 23rd March							
SS4 2300	Page						
Distance	4.62	Bogey 03:28		Target	07:00	30	
Dista	ance	D:	4:	Information		Miles to	
Total	Inter	Direc	ction	Intorn	nation	TC	
1.57	0.31	7		Cattle Grid		3.05	
2.17	0.60	8	=	(3)		2.45	
2.83	0.66	9		Chic	cane	1.79	
3.14	0.31	10	•			1.48	
3.72	0.58	11	1	Chic	cane	0.90	
4.46	0.74	12	K	⑤		0.16	

Saturday 23rd March								
SS4 230	0 Club / De	Ita Drives a	nd Control	s Hawthornt	hwaite 1	Page		
Distance	4.62	Bogey 03:28		Target	07:00	31		
Dist	ance	Direction		Information		Miles to		
Total	Inter	Direc	ction	Inforn	nation	TC		
4.62	0.16			Flying	Finish	0.00		
4.83	0.21	14		Sto				

Odtarday Lora maron							
From: Stag	ge Finish 4		To: TC5 N	icky Nook 1		Page	
Distance	1.22	Time Mins	06:00	Ave Speed Mph	13	32	
Dist	ance	Direction		lua fa una	4:	Miles to	
Total	Inter	Dire	ction	Inform	ation	TC	
0.00	0.00	1		\$\$4 ③	Stop	1.22	
0.03	0.03	2		Passage	e Check	1.19	
0.05	0.02	3	E	Scot	ton tang	1.17	
0.57	0.52	4	₽	Sco Gars Long	rton ttang	0.65	
1.01	0.44	5		Brewei	's Lane	0.21	
1.22	0.21	6		TC5 Stage A Stage Start I This	s 0.56 From	0.00	

SS5 S&W Fabrications / MB Nutrition Nicky Nook 1



Emergency Telephone Number 01995 262657

SS5 S	S&W Fabri	cations / N		on Nicky No	ook 1	Page
Distance	6.26	Bogey 04:42		Target	09:00	34
Dist	ance	Direc	tion	Information		Miles to
Total	Inter	Direc	tion	inionii	ation	TC
0.00	0.00	Sta	rt •	Stage		6.26
0.94	0.94	2		(3)		5.32
1.46	0.52	3		Care Advers	se Camber	4.80
1.65	0.19	4	•	Downhill Right	i Hand Bend	4.61
1.83	0.18	5	<i>(</i>	Bend & Dro	p Outside	4.43
2.00	0.17	6	%	Ford /	Bail	4.26

SS5 S	ook 1	Page				
Distance	6.26	Bogey 04:42 Target 09:00		35		
Dist	ance	Dive	-4:	Information		Miles to
Total	Inter	Direc	ction	Information		TC
2.14	0.14	7		Bale		4.12
2.38	0.24	8		(3)		3.88
2.49	0.11	9	•	Bale I	nside	3.77
2.95	0.46	10		Downhill Left Drop O		3.31
3.06	0.11	11		(3)		3.20
3.16	0.10	12				3.10

SS5 S	ook 1	Page				
Distance	6.26	Bogey	04:42	Target	09:00	36
Dista Total	ance Inter	Direc	ction	Inform	nation	Miles to
3.31	0.15	13				2.95
4.12	0.81	14	<i>y</i>			2.14
4.36	0.24	15		Chic	ane	1.90
4.43	0.07	16	···	Bus Stop		1.83
4.83	0.40	17				1.43
4.97	0.14	18	E	Butt Hi	II Lane	1.29

Saturday 23rd March							
SS5 S	SS5 S&W Fabrications / MB Nutrition Nicky Nook 1						
Distance	6.26	Bogey	Bogey 04:42 Target 09:00				
Dista Total	ance	Direc	ction	Inform	nation	Miles to	
5.75	1nter 0.78	19	⇒	Gonde	er Lane	0.51	
6.26	0.51	20	•	Chicane & F	lying Finish	0.00	
6.44	0.18	21		Sto	op)		

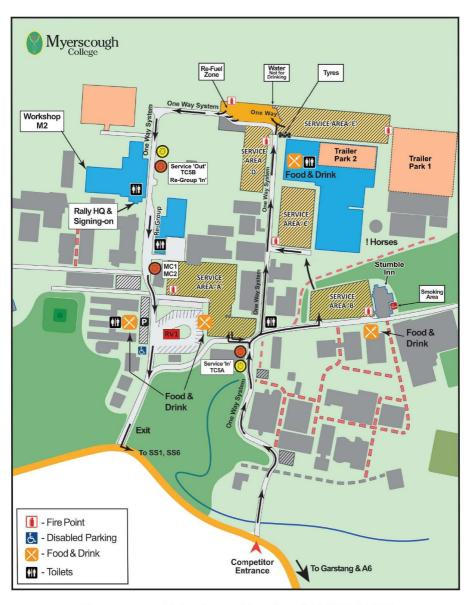
Emergency Telephone Number 01995 262657

From: Stag	ge Finish 5		To: TC5A Service In				
Distance	5.84			Ave Speed Mph	22	38	
Dista Total	ance Inter	Dire	ction	Information		Miles to TC	
0.00	0.00	1		\$855	Stop	5.84	
0.10	0.10	2				5.74	
0.24	0.14	3	□	Two Way Rai Juncti May L	ion 5	5.60	
1.29	1.05	≠		Claudh Schwol & C	ton	4.55	
2.18	0.89	5		Lon Ingli	gridge ewhite	3.66	
3.22	1.04	6		Presto	on	2.62	

Saturday 23rd March							
From: Stag	ge Finish 5		To: TC5A	Service In		Page	
Distance	5.84	Time Mins	16:00	Ave Speed Mph 22		39	
Dista Total	ance Inter	Dire	ction	ion Information		Miles to TC	
Iotai	inter	٩.	A C				
4.19	0.97	7		Cross O	ver M6	1.65	
4.79	0.60	8		The Ro	ebuck	1.05	
4.92	0.13	9		St Michael Right Har		0.92	
5.72	0.80	10	—	To Serv	ice In	0.12	
5.84	0.12	11		TC5A Se		0.00	

Saturday Service Areas & TC5A/B & MTC2 Locations

Page 40



Emergency Telephone Number 01995 262657

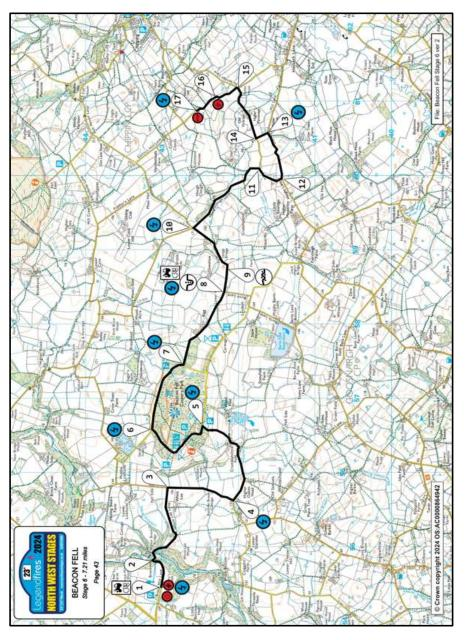
From: MC2	Regroup (Out	To: TC6 B	eacon Fell 2		Page
Distance	5.15	Time Mins	16:00	Ave Speed Mph	20	41

Dist	ance	Direction	Information	Miles to
Total	Inter	Direction	Illiormation	TC
0.00	0.00		MC2 Regroup Out.	5.15
0.11	0.11	2	Join St Michael's Road.	5.04
0.19	0.08	3	Ignore 'Service In' Entrance (To The Left) 2 Way Rally Traffic	4.96
0.99	0.80	4	Lancaster A6	4.16
1.84	0.85	5	Barton Grange Garden Centre (To The Left)	3.31
2.33	0.49	6	Oakenclough 5 Calder Vale 4 Inglewhite 3	2.82

From: MC2	Regroup (Out	t To: TC6 Beacon Fell 2			Page
Distance	5.15	Time Mins	16:00	Ave Speed Mph	20	42

Dista Total	ance Inter	Direction	Information	Miles to
2.70	0.37	7	Chipping Longridge	2.45
3.16	0.46	8	Two Way Rally Traffic To Junction 10 MayLane	1.99
4.10	0.94	9	Clauenton School & Church	1.05
5.10	1.00	10	Brock Mill Lane	0.05
5.15	0.05		TC6 Stage Arrival 6	0.00

SS6 White Feather Homes Beacon Fell 2



Emergency Telephone Number 01995 262657

Saturday 23rd March							
SS6	White F	eather F	lomes E	Beacon F	ell 2	Page	
Distance	7.21	Bogey	05:25	Target	11:00	44	
Dista	ance	Direction				Miles to	
Total	Inter	Direc	ction	Inforn	nation	TC	
0.00	0.00	1		Stage	Start	7.21	
0.26	0.26	2		Care Right	Hand Bend	6.95	
1.00	0.74	3	→	Bleasd	ale Road	6.21	
1.56	0.56	4	•	Crombleh	olme Fold	5.65	
2.41	0.85	5		Bales on Ins Prevent	ide Verge To Cutting	4.80	
3.02	0.61	6		Long Chip	iridge pping	4.19	

Saturday 23rd March							
SS6 White Feather Homes Beacon Fell 2							
Distance	7.21	Bogey 05:25 Target 11:00		45			
Dista	ance			Information		Miles to	
Total	Inter	Direc	ction	Inforn	nation	TC	
3.69	0.67	7		Rig L	ane	3.52	
4.40	0.71	8)—)	Bus Stop	_	2.81	
4.58	0.18	9		Care. In 0.	cane 09 Hidden pet On Right	2.63	
5.04	0.46	10		Bale O	n Apex	2.17	
5.80	0.76	11	<i>></i>			1.41	
6.03	0.23	12	_			1.18	

Saturday 23rd March							
SS6	SS6 White Feather Homes Beacon Fell 2						
Distance	7.21	Bogey	Bogey 05:25 Target 11:00				
	ance	Direc	rtion	Inform	nation	Miles to	
Total	Inter	Direc	, tion	11110111	iation	TC	
6.43	0.40	13		3		0.78	
6.53	0.10	14	→	Bales Chipp	Inside	0.68	
7.01	0.48	15	_	The Preceedi Bend Will H Protecting	lave Bales	0.20	
7.21	0.20	16	1	Flying	Finish	0.00	
7.40	0.19	17	1	Sto))		

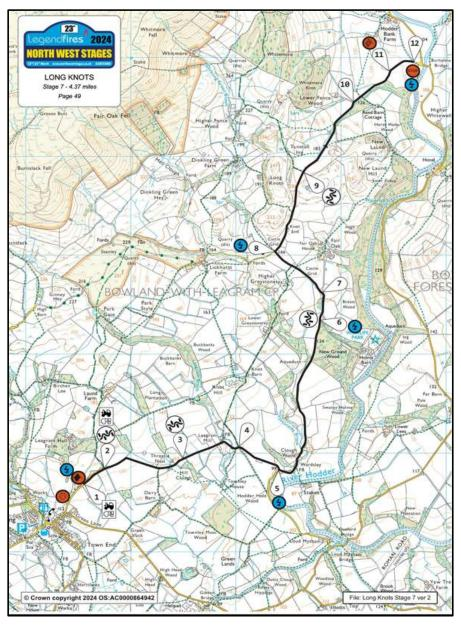
From: Stage Finish 6			To: TC7 Long Knots 2			Page	
Distance	1.39	Time Mins	06:00	06:00 Ave Speed Mph 14			
Dista	ance Inter	Dire	ction	Inform	ation	Miles to	

Dist	ance	Direction	Information	Miles to
Total	Inter	Direction	Information	TC
0.00	0.00	1	SS6 Stop	1.39
0.15	0.15	2		1.24
0.85	0.69	3	Chipping Inglewhite	0.55
1.06	0.20	4	30	0.35
1.14	0.10	5	Chipping Village Hall	0.25
1.21	0.07			0.18

From: Stage Finish 6			To: TC7 Long Knots 2			Page
Distance	1.39	Time Mins	06:00	Ave Speed Mph	14	48

Dist Total	ance Inter	Direction	Information	Miles to TC
1.34	0.13	7	War Memorial	0.05
1.39	0.05	8	TC7 Stage Arrival 7	0.00

SS7 WHITE'S BAKERY Long Knots 2



Emergency Telephone Number 01995 262657

	Saturday 23rd March							
SS7 WHITE'S BAKERY Long Knots 2						Page		
Distance	4.37	Bogey	03:17	Target	07:00	50		
	ance	Direction		Pirection Information		Miles to		
Total	Inter					TC		
0.00	0.00	1			Stage Start 1		4.37	
0.17	0.17	2	2		Chicane			4.20
0.70	0.53	3	•	Chicane (On Jump)	3.67		
1.04	0.34		_			3.33		
1.32	0.28	5		Dunsop	Bridge 5	3.05		
2.41	1.09	6	1	Wild Bo Chic	oar Park cane	1.96		

SS	SS7 WHITE'S BAKERY Long Knots 2							
Distance	4.37	Bogey	03:17	Target	07:00	51		

Dist	ance	Direction	Information	Miles to
Total	Inter	Direction	information	TC
2.59	0.18	7	Care Bad Dips & Bumps To Junction 8	1.78
2.99	0.40	8	(3)	1.38
3.52	0.53	9	Chicane	0.85
4.08	0.56	10		0.29
4.37	0.29	11	Flying Finish	0.00
4.53	0.16	12	Stop Stop	

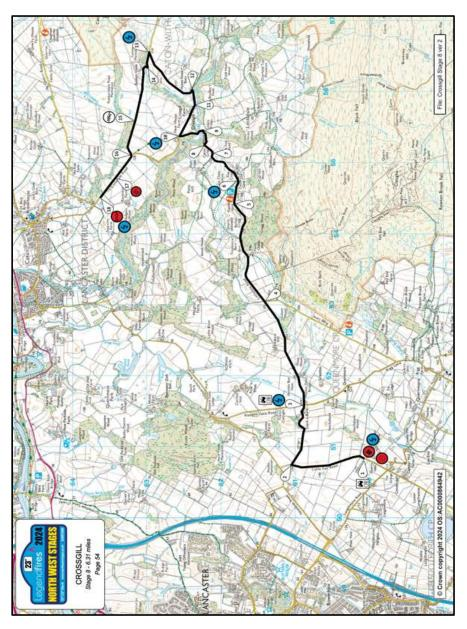
From: Stag	rom: Stage Finish 7 To: TC8 Crossgill 2			Page			
Distance	14.11	Time Mins	35:00	35:00 Ave Speed Mph 25			
Dieta				1		Miles to	

Dista Total	ance Inter	Direction	Information	Miles to TC
0.00	0.00	1	SS7 Stop	14.11
1.40	1.40	2	Dunsop Bridge	12.71
1.47	0.07	3	Lancaster 15	12.64
1.56	0.09		Dunsop Bridge Village Hall	12.55
7.37	5.81	5	Scotton 7	6.74
8.69	1.32		Quernmore 5 1/4 Lancaster 7 1/4	5.42

From: Stage Finish 7			To: TC8 Crossgill 2			Page
Distance	14.11	Time Mins	35:00	Ave Speed Mph	25	53
Dista	Distance		_1:	l	- 1.	Miles to

Dista Total	ance Inter	Direction	Information	Miles to
Total	IIILEI	<u>†</u>		10
10.52	1.83	7	Quernmore Lancaster	3.59
12.91	2.39	8	Quernmore 30	1.20
13.00	0.09	9		1.11
13.98	0.98	10	Rally Traffic Approaching And Turning Right Littlefell Lane	0.13
14.11	0.13		TC8 Stage Arrival 8	0.00

SS8 JD Mounsey Crossgill 2



Emergency Telephone Number 01995 262657

Saturday 23rd March								
SS8 JD Mounsey Crossgill 2						Page		
Distance	6.31	Bogey	Bogey 04:44 Target 09:00					
Dista	Distance Direction Information		Direction		Miles to			
Total	Inter	Direc	ction	Intorn	nation	TC		
0.00	0.00				Start oon Farm	6.31		
0.62	0.62	2			2		dale	5.69
1.20	0.58	3	_	→→ 関	3	5.11		
2.19	0.99	4		Heights	s Farm	4.12		
3.16	0.97	5		Cattle	e Grid	3.15		
3.37	0.21		=	Cattle	e Grid	2.94		

SS8 JD Mounsey Crossgill 2						Page
Distance	6.31	Bogey	04:44	Target	09:00	56

	ance	Direction	Information	Miles to
Total	Inter			TC
3.71	0.34	7	Cattle Grid	2.60
3.81	0.10	8	Care Right Hand Bend Drop Outside	2.50
3.94	0.13	9		2.37
4.14	0.20	10	(3)	2.17
4.44	0.30	11	Littledale Hall	1.87
4.58	0.14	12		1.73

		Satur	day 23rd	March				
	SS8 J	D Mouns	Mounsey Crossgill 2					
Distance	6.31	Bogey 04:44 Target 09:00				57		
	ance	Direction		Information		Direction Information		Miles to
Total	Inter	Birection		TC				
5.12	0.54	13		(3)		1.19		
5.26	0.14	14	J	Care Right Ha Outs	nd Bend Drop side	1.05		
5.76	0.50	15		Chic	cane	0.55		
6.09	0.33	16	*			0.22		
6.31	0.22	17	1	Flying	Finish	0.00		
6.54	0.23			St	ор			

Emergency Telephone Number 01995 262657

18

From: Stag	je Finish 8		To: TC9 H	awthornthwa	aite 2	Page
Distance	12.81	Time Mins	31.111		25	58
Dista	ance	Divo	ction	Inform	otion	Miles to
Total	Inter	Dire	ction	Intorn	lation	TC
0.00	0.00	1			SS8 Stop	
0.28	0.28	۲ ۲ 2	۲	<u>30</u>		12.53
0.48	0.20	3	٩	20		12.33
0.64	0.16	4		COLUMN TO THE PROPERTY OF THE		12.17
1.16	0.52	5		Сору	Lane	11.65
1.39	0.23	6			nmore 4 eroe 26	11.42

From: Stage Finish 8			To: TC9 Hawthornthwaite 2			Page
Distance	12.81	Time Mins	31:00	Ave Speed Mph	25	59

Dist	ance	Direction	Information	Miles to
Total	Inter	Direction	information	TC
3.42	2.03	7		9.39
4.18	0.76	8		8.63
4.35	0.17	9	Newlands Road	8.46
4.96	0.61	10	GIVE	7.85
5.73	0.77	11	Competing Cars Approaching And Turning Right Galgate 312	7.08
6.77	1.04	12	Abbeystead 6	6.04

		Satur	day 23rd	March		
From: Stag	je Finish 8		To: TC9 H	To: TC9 Hawthornthwaite 2		
Distance	12.81	Time Mins	31:00	Ave Speed Mph	25	60
Dista		Dire	Direction		ation	Miles to
Total	Inter	5			ution	TC
7.59	0.82	13				5.22
8.02	0.43	14	<u> </u>	CONE		4.79
9.16	1.14	15		Bowlan Barn	d	3.65
10.28	1.12	16		₩		2.53
12.16	1.88	17		Abbeystea	d _{1/2}	0.65
12.65	0.49	,		Abbeystead Hall. Turn R	l Village light Into	0.16

Emergency Telephone Number 01995 262657

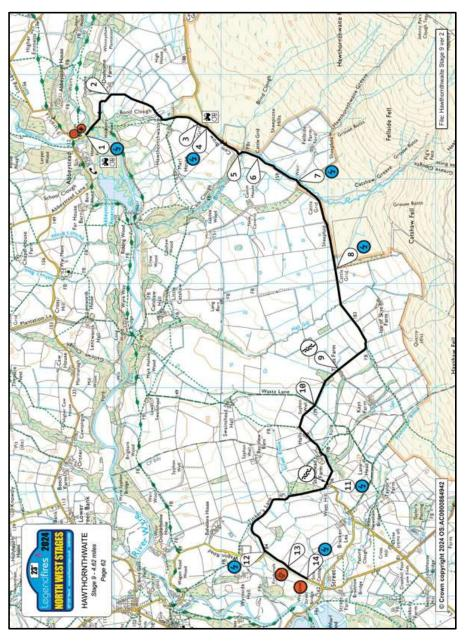
18

Car Park If Instucted.

From: Stage Finish 8			To: TC9 Hawthornthwaite 2			Page
Distance	12.81	Time Mins	31:00	Ave Speed Mph	25	61

Dist	ance	Direction	Information	Miles to
Total	Inter	Direction	information	TC
12.75	0.10	19	Through Stone Pillars	0.06
12.81	0.06	20	TC9 Stage Arrival 9	0.00
			N 04005 000057	

SS9 2300 Club / Delta Drives and Controls Hawthornthwaite 2



Emergency Telephone Number 01995 262657

Saturday 23rd March							
SS9 2300	0 Club / De	Ita Drives aı	nd Controls	s Hawthornt	thwaite 2	Page	
Distance	4.62	Bogey	03:28	Target	07:00	63	
Dista	ance			Information		Miles to	
Total	Inter	Direction		Inforn	nation	TC	
0.00	0.00	1	1		Stage Start Stage Start		4.62
0.29	0.29	2				4.33	
0.86	0.57	3	=	Cattle Grid		3.76	
0.93	0.07	4		>= > ₹	9	3.69	
1.16	0.23	5				3.46	
1.26	0.10	6		Cattle	e Grid	3.36	

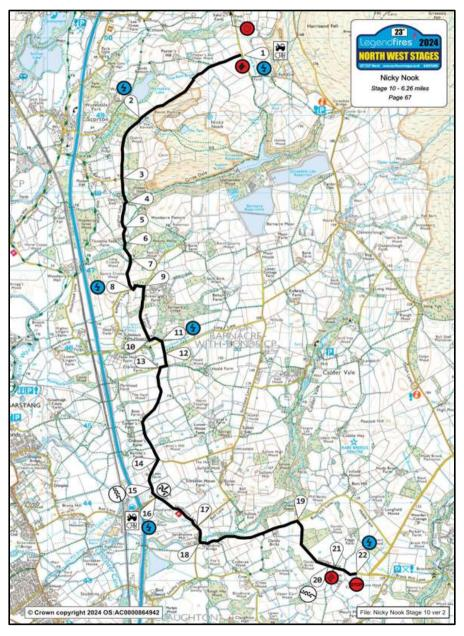
Saturday 23rd March						
SS9 2300	O Club / De	Ita Drives aı	nd Control	s Hawthornt	hwaite 2	Page
Distance	4.62	Bogey	Bogey 03:28		07:00	64
Dista	ance	Direction Information			Miles to	
Total	Inter	Direc	Direction		nation	TC
1.57	0.31	7	7		Cattle Grid	
2.17	0.60	8	≣	(3)		2.45
2.83	0.66	9	,	Chicane		1.79
3.14	0.31	10	•			1.48
3.72	0.58	11	1	Chic	ane	0.90
4.46	0.74	12	€	(3)		0.16

Legend Fires North West Stages 2024

	Saturday 23rd March						
SS9 2300	Club / De	lta Drives ar	nd Control	s Hawthorn	thwaite 2	Page	
Distance	4.62	Bogey	03:28	Target	07:00	65	
Dista	Distance		Direction		nation	Miles to	
Total	Inter	Birection		11110111		TC	
4.62	0.16	13		Flying Finish		0.00	
4.83	0.21	14		Stop			

Saturday 23rd March							
From: Stage Finish 9			To: TC10 I	To: TC10 Nicky Nook 2			
Distance	1.22	Time Mins	06:00	Ave Speed Mph	13	66	
Distance		Direction		Information		Miles to	
Total	Inter	Direction		momation		TC	
0.00	0.00			SS9 Stop		1.22	
0.03	0.03	2		Passage	Check	1.19	
0.05	0.02	3	E	Scorte		1.17	
0.57	0.52	4	□	Scort Garsta Long L	ang	0.65	
1.01	0.44	5		Brewers	Lane	0.21	
1.22	0.21	•		TC10 Stage The Stage St From This	art Is 0.56	0.00	

SS10 S&W Fabrications / MB Nutrition Nicky Nook 2



Emergency Telephone Number 01995 262657

SS10 S&W Fabrications / MB Nutrition Nicky Nook 2 Page							
SS10 S&W Fabrications / MB Nutrition Nicky Nook 2							
Distance	6.26	Bogey	04:42	Target	09:00	68	
Dista	ance						
Total	Inter	Direction		Information		TC	
0.00	0.00	Start 1		Stage Start		6.26	
0.94	0.94	2	_	3		5.32	
1.46	0.52	3		Care Adver	se Camber	4.80	
1.65	0.19	4		Downhill Righ	it Hand Bend	4.61	
1.83	0.18	5		Bend & Dro	pp Outside	4.43	
2.00	0.17	6	} •	Ford .	/ Bail	4.26	

SS10 S&W Fabrications / MB Nutrition Nicky Nook 2						
Distance	6.26	Bogey	04:42	Target	09:00	69
Distance		Direction		Information		Miles to
Total	Inter	Direction		IIIIOIIIIatioii		TC
2.14	0.14	7		Bale		4.12
2.38	0.24	8		(3)		3.88
2.49	0.11	9		Bale Inside		3.77
2.95	0.46	10		Downhill Left Hand Bend Drop Outside		3.31
3.06	0.11	11		(3)		3.20
3.16	0.10	12				3.10

SS10 S&W Fabrications / MB Nutrition Nicky Nook 2						
Distance	6.26	Bogey	04:42	Target	09:00	70
Dista Total	ance Inter	Direction		Information		Miles to
3.31	0.15	13				2.95
4.12	0.81	14	Я			2.14
4.36	0.24	15	`	Chica	ane	1.90
4.43	0.07	16	••	Bus Stop		1.83
4.83	0.40	17				1.43
4.97	0.14	18	-	Butt Hil	II Lane	1.29

Saturday 25rd March						
35103	SS10 S&W Fabrications / MB Nutrition Nicky Nook 2					Page
Distance	6.26	Bogey	04:42	Target	09:00	71
Dista	ance	D'		1		Miles to
Total	Inter	Direc	ction	Inform	nation	TC
5.75	0.78	19		Gonder Lane		0.51
6.26	0.51	20		Chicane & Flying Finish		0.00
6.44	0.18	21		Stop		

Saturday 25rd March						
From: Stag	rom: Stage Finish 10 To:TC10A/MC3 Garstang			Page		
Distance	7.20	Time Mins	17:00	Ave Speed Mph	26	72
Dista	ance	Dire	ction	Inforn	action	Miles to
Total	Inter	Dire	ction	Intorn	lation	TC
0.00	0.00	1		Stop		7.20
0.10	0.10					7.10
0.24	0.14	3		Two Way Ra Junct	tion 7	6.96
1.29	1.05	# # # # # # # # # # # # # # # # # # #		Clayof School & G	nton Church	5.91

Emergency Telephone Number 01995 262657

5.02

4.56

Garstang

Garstang Preston

GIVE

2.18

2.64

0.89

0.46

5

6

From: Stag	From: Stage Finish 10 To:TC10A/MC3 Garstang			Page		
Distance	7.20	Time Mins	17:00	Ave Speed Mph	26	73

Dist	ance	- Direction Information		Miles to
Total	Inter	Direction	IIIIOIIIIatioii	TC
3.01	0.37	7	Keep Right At Triangle. Care Crossing A6	4.19
6.51	3.50	8	Croston Road Right Hand Lane	0.69
6.99	0.48	9	Croston Road	0.21
7.05	0.06	10	Windsor Road	0.15
7.20	0.15	**************************************	Left Into Booths Car Park Follow Arrows to TC10A Holding Control (In)Early Arrival Permitted. TC10B Time Will Be Given At TC10A	0.00

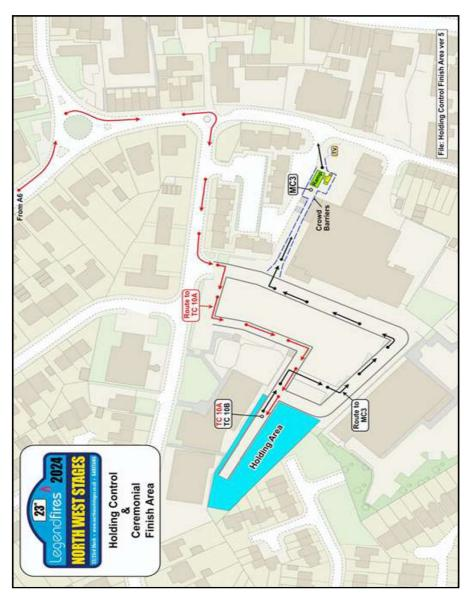
Proceed From TC10B To The Finish Ramp MC3 On Cherestanc Square using The Route On Map Page 74. And Following Marshals Instructions.

Please Exercise Extreme Care As This Is A Public Car Park.

Speed Limit 10Mph Max Please

Garstang Holding Control & Ceremonial Finish

Page 74



Emergency Telephone Number 01995 262657

Damage Disclaimer

Page

75

	Damage Declarati	ion Form	Car Num	ber			
	I Have been involved in an incident that has caused damage to persons or third party property on this event.						
	I Have NOT been involved damage to persons or						
F	Stage Number	Any other Competitor Involved	YES	NO			
ACIDEN	Junction Number	Any Marshals involved	YES	ОИ			
DETAILS OF INCIDENT	Details of incident		16				
	Driver Name						
	Signature						
RETIREM Retired on		ient					
ways to imp receive any	INAIRE ou have enjoyed the North We prove the event to the benefit y constructive criticism. Pleas would like to see changed or i	of you the Competitor and e indicate if there are any	l would be pl	eased to			

Tyre Declaration

Page

76

DOFE UK nisers at the conclusion of the event act of the tyre quantities will be	Barcode (BRC use only)		
MOCOFSDOFE U	Quantity (incl. Spares) Barr		
Car No.: Competitors must complete below from with complete accuracy, paying close attention to the quantity of tyres used. Mease submit this form to the Event Organisers at the conclusion of the event with your Damage Declaration. Please surrender this form to the Event Scrutineers on request in order to facilitate a spot check. Any Competitor found to be in breach of the tyre quantities will be penalised in accordance with C2.1 of the 2024 General Regulations.	Tyres used		

Tyre Declaration Form

Legend Fires North West Stages 2024

Event Name:

Please submit this form with your Damage Declaration.

Results Query Form

Page 77

Results Enquiry Form

Please use this form to query any times or penalties on the published results whether intrim or provisional.

Complete the form as fully as possible and hand it in to the Competitor Liaison Officer Rally H.Q.

Your query will be investigated and the answer displayed on the official notice board

THIS IS NOT A PROTEST FORM

NAME	CAR NUMBER
EXACT NATURE OF QUE	RY
RESULTS TEAM REPLY	
RESOLTS TEAM REFE	
SIGNED	
POSITION	
TIME / DATE	

Page

78

Alternative

Road

Book

From: TC1&6 Arrival Beacon Fell To: TC2&7 Arrival Long Knots					Page	
Distance to Rejoin Roadbook	5.96	Revised Road Time	18 Mins	Speed Mph	24	79
Dist	ance	Direct	ion	Inform	ation	Miles to
Total	Inter	Direct	ion	IIIIOIII	iation	TC
0.00	0.00	•		Arrival SS1&6 Make a 'U' Turn		5.96
0.05	0.05	2		May La	ane	5.91
0.19	0.14	3		Bleasdale Lane		5.77
0.47	0.28			Ble Ch	asdale ipping	5.49
1.35	0.88	5	-	Long Chip	ridge ping	4.61
3.39	2.04	6	4 /4	Oakencle	ough Road	2.57

From: TC1&6 Arrival Beacon Fell		To: TC2&7 Arrival Long Knots			Page	
Distance to Rejoin Roadbook	5.96	Revised Road Time	18 Mins	Speed Mph	24	80

11			·	
Dist Total	ance Inter	Direction	Information	Miles to TC
3.85	0.46	7		2.11
4.69	0.84	8	Clitheroe Longridge Chipping	1.27
5.21	0.52	9		0.75
5.45	0.24	10	Chipping Clitheroe	0.51
5.96	0.51	11	Rejoin Roadbook Leg 1 - Page 13 Junction 2 Leg 2 Page 47 Junction 2	1.24 Miles To Arrival SS2&7
I				

Road Time For This Full Section (7.20 Miles) To TC2&7 (Arrival Long Knots) Is 18 Minutes. Please Amend Your Timecard To Reflect This.

From: TC2&7 Arrival Long Knots To: TC3&8 Arrival Crossgill				
Distance to Rejoin Roadbook	5.89	Revised Road Time 48 Mins	Speed Mph 25	81
Dist	ance	Direction	Information	Miles to
Total	Inter	Direction	information	TC
0.00	0.00	1	Arrival SS2&7 Make a 'U' Turn	5.89
0.05	0.05	2	War Memorial	5.84
1.49	1.44		Preston Clitheroe Longridge Whitewell	4.40
1.72	0.23	4	Trough Of Bowland Brownsholme Hall	4.17
2.03	0.31	5		3.86
3.23	1.20	6	Whitewell Slaidburn Lancaster	2.66

From: TC2&7 Arrival Long Knots			To: TC3&8 Arrival Crossgill			Page
Distance to Rejoin Roadbook	5.89	Revised Road Time	48 Mins	Speed Mph	25	82

Distance		Direction	Information	Miles to
Total	Inter	Direction	inionilation	TC
5.09	1.86	7	The Inn At Whitewell	0.80
5.89	0.80	8	Rejoin Roadbook Leg 1 - Page 18 Junction 1 Leg 2 Page 52 Junction 1	14.11 Miles To Arrival SS3&8

Road Time For This Full Section (20.00 Miles) To TC3&8 (Arrival Crossgill) Is 48 Minutes.

Please Amend Your Timecard To Reflect This.

From: TC3&8 Arrival	To: TC4&9 Arrival Hawthornthwaite			Page	
Distance to Rejoin Roadbook	Revised Road Time	18 Mins	Speed Mph	24	83

Distance		Direction	Information	Miles to
Total	Inter	Bircotion	momation	TC
0.00	0.00	1	Arrival SS3&8 Make a 'U' Turn	0.13
0.13	0.13	2	Rejoin Roadbook Leg 1 - Page 25 Junction 11 Leg 2 Page 59 Junction 11	7.08 Miles To Arrival SS4&9

Road Time For This Full Section (7.21 Miles) To TC4&9 (Arrival Hawthornthwaite) Is 18 Minutes.

Please Amend Your Timecard To Reflect This.

From:TC4&9 Arrival Hawthornthwaite To: TC5&10 Arrival Nicky Nook						Page
Distance to Rejoin Roadbook	4.76	Revised Road Time	15 Mins	Speed Mph	24	84
Dista	ance	Divo	-4: o	lue for wo		Miles to
Total	Inter	Dire	ction	Inforn	iation	TC
0.00	0.00	•		Arrival SS4&9 Make a 'U' Turn		4.76
0.06	0.06	2		Through Stone Pillars 2 Way Rally Traffic To J4		4.70
0.66	0.60	3		Dolphinholme 3		4.10
2.54	1.88	4		Dolphi Lanc	nholme aster	2.22
3.23	0.69	5	የ	Dolphir	nholme	1.53
3.37	0.14	6				1.39

From:TC4&9 Ar	rival Hawthornt	hwaite	To: TC5&10 Arrival Nicky Nook			waite To: TC5&10 A		Arrival Nicky Nook	
Distance to Rejoin Roadbook	4.76	Revised Road Time 15 Mins		Speed Mph	24	85			
Dist	ance	Dire	ction	Inforn	nation	Miles to			
Total	Inter	Dire	Ction	11110111	iation	TC			
3.63	0.26	7		Scorton Garstang		1.13			
4.06	0.43	8		GIVE		0.70			
4.76	0.70	9		Leg 1 - Junc Leg 2 F	oadbook Page 32 tion 3 Page 66 tion 3	1.17 Miles To Arrival SS5&10			

Road Time For This Full Section (5.93 Miles) To TC5&10 (Arrival Nicky Nook) Is 15 Minutes.

Please Amend Your Timecard To Reflect This.

From: TC5 Arrival Nicky Nook To: TC5A (Service In)						
Distance to Rejoin Roadbook	8.88	Revised Road Time	24 Mins	Speed Mph	25	86
Dist	ance	Dire	ction	Inform	nation	Miles to
Total	Inter	Dire		11110111	iation	TC
0.00	0.00	•		Arrival SS5 Make a 'U' Turn		8.88
0.21	0.21	2				8.67
1.01	0.80	3				7.87
1.88	0.87	99		Scor	rton	7.00
2.05	0.17	5		Spar Spar		6.83
3.05	1.00	6	γ ?	30		5.83

From: TC5 Arrival Nicky Nook			To: TC5A (Service In)			Page
Distance to Rejoin Roadbook	8.88	Revised Road Time	24 Mins	Speed Mph	25	87

Dista Total	ance Inter	Direction	Information	Miles to TC
3.42	0.37	7	Preston A6 Blackpool (A586) Join A6	5.46
4.12	0.70	8	000=	4.76
7.62	3.50	9	Oakendough 5 Caldel Vale 4 Inglewhite 3	1.26
8.16	0.54	10		0.72
8.88	0.72	The Roebuck	Rejoin Roadbook Leg 1 - Page 39 Junction 8	1.05 Miles To TC5A

Road Time For This Full Section (9.93 Miles) To TC5A (Service In) Is 24 Minutes.

Please Amend Your Timecard To Reflect This.

From: TC10	Arrival Nick	y Nook	To: TC10A	(Holding C	ontrol In)	Page
Distance to Rejoin Roadbook	4.12	Revised Road Time	14 Mins	Speed Mph	21	88
Dista	ance	Dina	-4:	lue for une	4:	Miles to
Total	Inter	Dire	ction	Inforn	nation	TC
0.00	0.00	•		Arrival Make a '		4.12
0.21	0.21	2				3.91
1.01	0.80	3				3.11
1.88	0.87	\rightarrow 4	Υ	Sco.	rton	2.24
2.05	0.17	5		Sp	ar	2.07
3.05	1.00	6	9	30		1.07

From: TC10	Arrival Nick	y Nook	To: TC10A	(Holding Control In)		Page
Distance to Rejoin Roadbook	4.12	Revised Road Time	14 Mins	Speed Mph	21	89
Distance		Direction		etion Information		Miles to
Total	Inter					TC
3.42	0.37	7		Blackpoo	on A6 ol (A586) u A6	0.70
4.12	0.70	8		Rejoin F Leg 2	Roadbook Page 73 ction 8	0.69 Miles To TC10A

Road Time For This Full Section (4.81 Miles) To TC10A (Holding Control In) Is 14 Minutes.

Please Amend Your Timecard To Reflect This.



Manufacturers of high quality products for the tiling & flooring industries



www.kelmore.co.uk

Kelmore Ltd, The Dell, Berry Way, Chorley, PR7 6RA
Tel: 01257 830511 Email: info@kelmore.co.uk



HANDBUILT IN LANCASHIRE

All Legend Fires are hand designed assembled and manufactured at our Blackburn headquarters. We use British suppliers for most of our raw materials qualifying us for the Made In Britain license

As a token of appreciation for your support, we're delighted to offer all Legend Fires North West Stages attendees 10% discount on any of our products. Simply use the code NWS10 or mention it when placing your order via phone.





@@legendfires @@legendfires | | | | | | | |

